

AAF UAS Update



JASON TOMLINSON

Pacific Northwest National Laboratory

ARM/ASR PI Meeting, October 25, 2022





ArcticShark Technical Specifications

Wingspan: 22'

• Length: 14' 3"

Empty Weight: 427 lbs.

Max T/O Weight: 650 lbs.

Max Payload: 100 lbs.

Payload Power: 2,500 W

Underwing Hard Points: 4

Max Altitude: 18,000 ft

Endurance: 8 hrs

Flight Speed: 64 knots

SatCom Capabilities

Over the horizon ops

ADS-B in and out

 Onboard radios for communication with ATC and Visual Observers

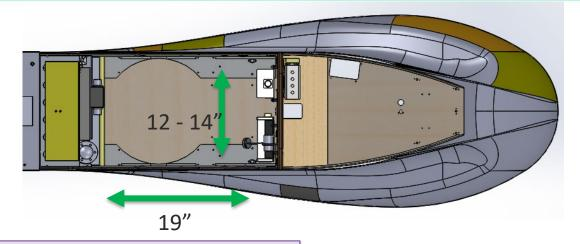








- VectorNav (VN) 200: Position and Attitude
- Aircraft Integrated Meteorological Measurement System (AIMMS)-30: Pressure, Temperature, RH, and 3-D winds (10-Hz)
- ALTUM Camera: Multispectral Images
- Apogee IR Thermometer: Surface Temperature



- <u>Aerosol Counting, Composition, Extinction and Sizing System (ACCESS):</u> Aerosol composition, number, size, and absorption
- Portable Optical Particle Spectrometer (POPS): Aerosol size distribution (~0.13 to 3 μm)
- Li-Cor 840A: H₂0 and CO₂ (2-Hz)
- IsoKinetic Aerosol Inlet
 - EE08: Sample line temp and RH
- Cloud Droplet Probe: Cloud and Aerosol size distribution (~2 to >10 μm)








ArcticShark Payload

- Vector
- Aircraf System and 3-l
- <u>ALTUN</u>
- Apoge
- Aeros Aeroso
- Portab 3 µm)
- Li-Cor
- <u>IsoKin</u>
 - EE
- Cloud I











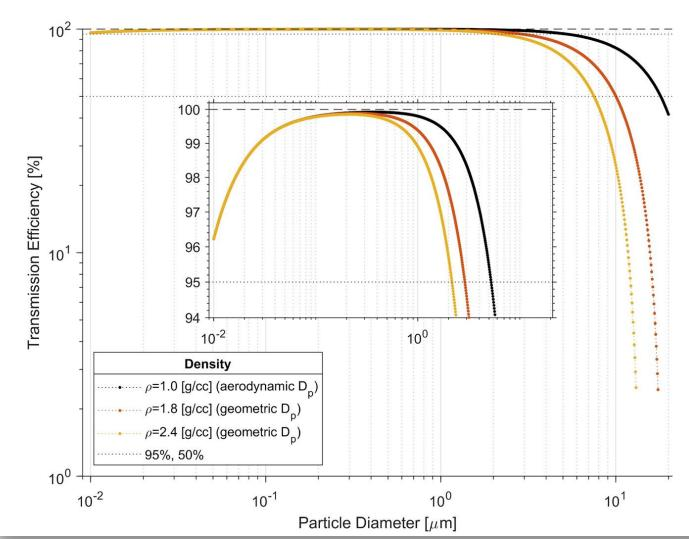
- Inlet tip is in the free air-stream
- Aligned with a 5-port Gust Probe
- Delivers air sample with minimal distortion of the aerosols and trace gases





Isokinetic Aerosol Inlet



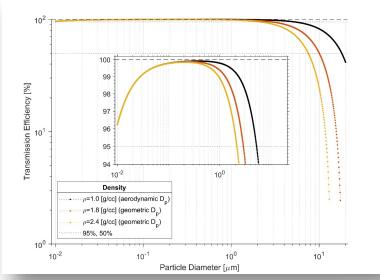


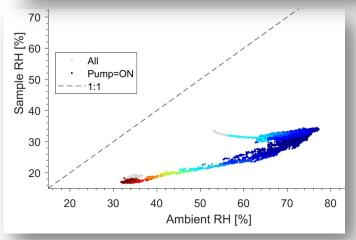


Isokinetic Aerosol Inlet



- Inlet tip is in the free air-stream
- Aligned with a 5-port Gust Probe
- Delivers air sample with minimal distortion of the aerosols and trace gases
- Control relative humidity below 40% (as per WMO/GAW recommendations)
- Provide sufficient air flow for the payload and back vacuum for the pumpless instrumentation
- Has been successfully flown on 2 UAS platforms
- Next step is automatic control





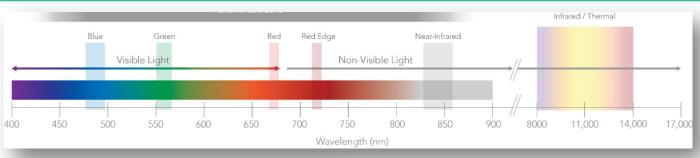




ALTUM – Multispectral Camera


- Multispectral images are routinely captured form the aircraft
 - Reflectance tarps are flown over on multiple passes during aerosol sampling
 - Calibration
 - Investigating impacts of altitude/AOD
- Also fly dedicated imaging flights
 - Legs are not flown in series to minimize turning
- Python scripts are under development to routinely process the data









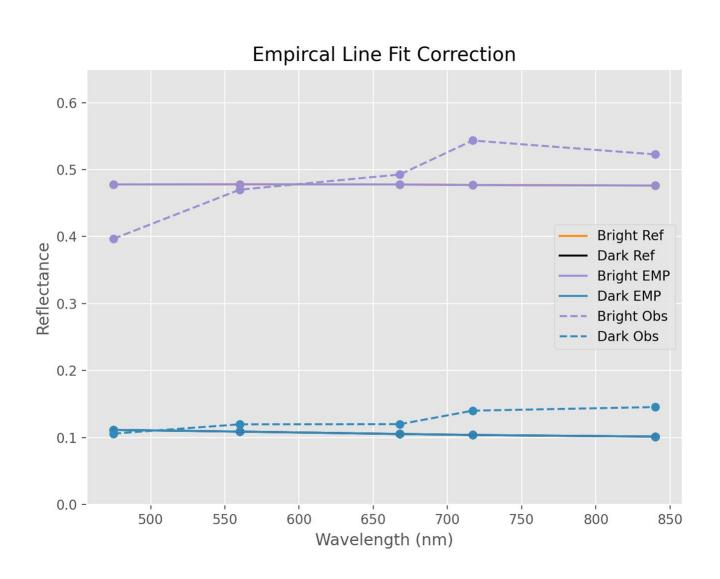














Multispectral Mentor & Products





Jerry Tagestad

Chand D., L.K. Berg, J.D. Tagestad, B. Putzenlechner, Z. Yang, S. Tai, and J.D. Fast. 2022. "Fine Scale Variability in Green Vegetation Fraction Over the Southern Great Plains Using Sentinel-2 Satellite: A Case Study." *Remote Sensing Applications: Society and Environment* 27. PNNL-SA-164656. doi:10.1016/j.rsase.2022.100799



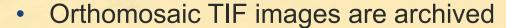
Multispectral Mentor & Products





Jerry Tagestad

Chand D., L.K. Berg, J.D. Tagestad, B. Putzenlechner, Z. Yang, S. Tai, and J.D. Fast. 2022. "Fine Scale Variability in Green Vegetation Fraction Over the Southern Great Plains Using Sentinel-2 Satellite: A Case Study." *Remote Sensing Applications: Society and Environment* 27. PNNL-SA-164656. doi:10.1016/j.rsase.2022.100799



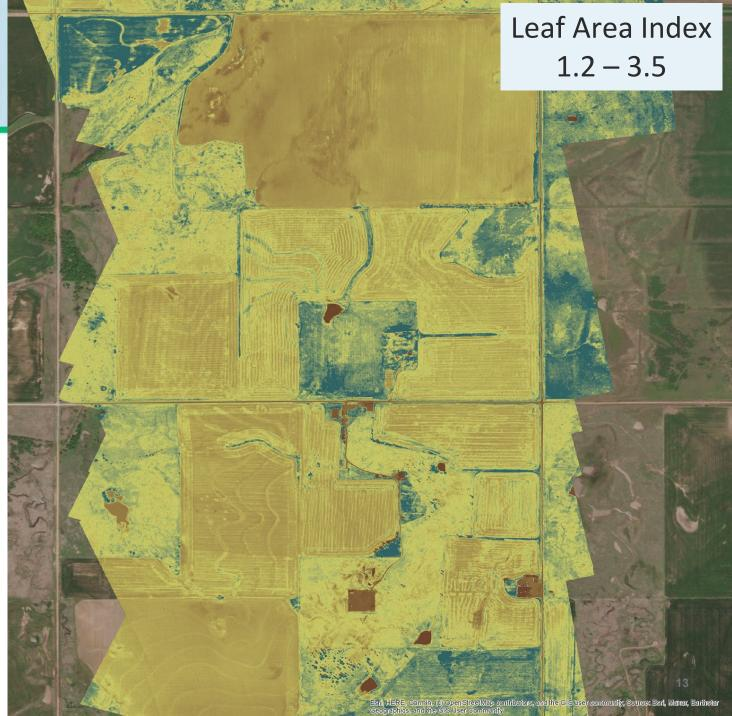
- 6 bands represented per pixel that represent surface reflectivity
- Surface temperature for the 6th band
- These images can be converted into gridded products which can be used for analysis.
- November 2021 TIF images have been submitted to OME
- July 2022 will be submitted in the next few weeks

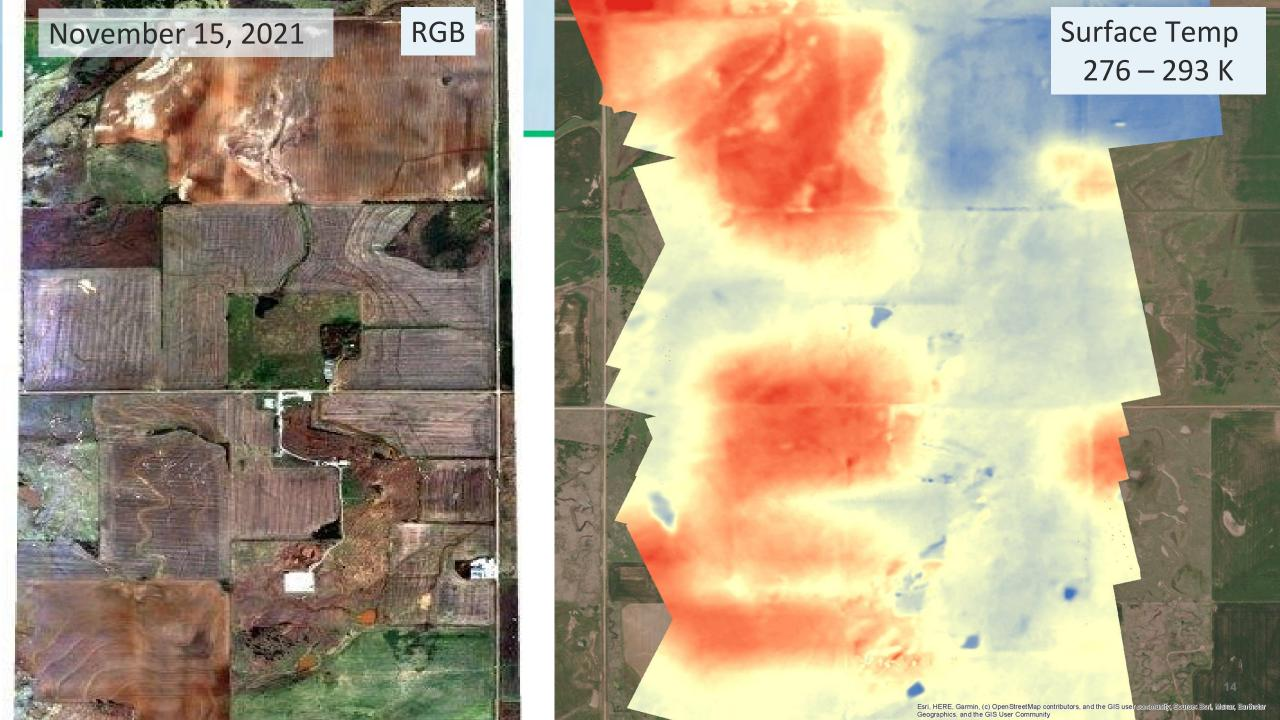
















- Rome, NY February 2022
 - 1.8 Hours, 1 Flights
 - Solved an engine temp indicator issue
 - Pneumatic mast installation
 - Tracker Head at 25 ft AGL
- Rome, NY May 2022
 - 6.8 Hours, 5 Flights
 - Fully Instrumented test flights
- SGP Blackwell, OK July 2022
 - Operated under a COA
 - 12.5 Hours, 7 Flights
 - Staggered Visual Observers
 - Fully instrumented flights
 - Hot environment and operations were mostly confined to the morning

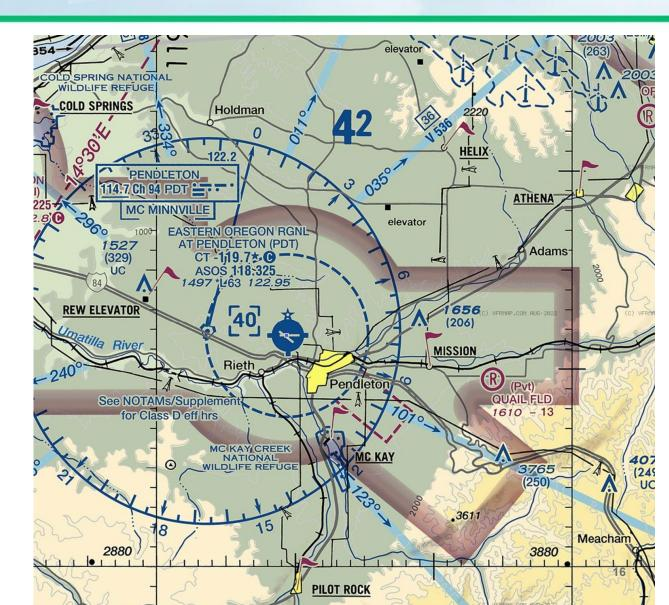




Preparing for 2023 ArcticShark Flight Operations – November and February



- Implement SGP Lessons Learned
 - Payload bay temperatures were too high
 - Moved the pump
 - Added a vent
 - We need to fly lower to achieve science objectives
 - Goal is below 1,000 ft AGL over the SGP site
 - Ideally down to 500 ft AGL
 - Verify a solid Silvus radio link
 - We will practice in November
- Verify stall speed with a full payload package
 - Instrumented wings
 - Sample inlet
 - Payload installed
- Optimize ALTUM sampling pattern







ArcticShark – Upcoming Actions in the next 12 months

Flight Operations and Technician Training	Pendleton, OR	PNNL, MSU, and NASC	November 2022
Technician training	Pasco, WA	PNNL and NASC	December 2022
Flight Operations	Pendleton, OR	PNNL and NASC	February 2023
Science Missions with staggered VOs at SGP	Blackwell, OK	PNNL, MSU, and NASC	March, June, and August 2023

ARM baseline capability for at least the next few years





Questions | Comments

Observational data from uncrewed systems over

Southern Great Plains

Fan Mei et al.

Earth System Science Data

July 2022

14(7):3423-3438

DOI:10.5194/essd-14-3423-2022



